
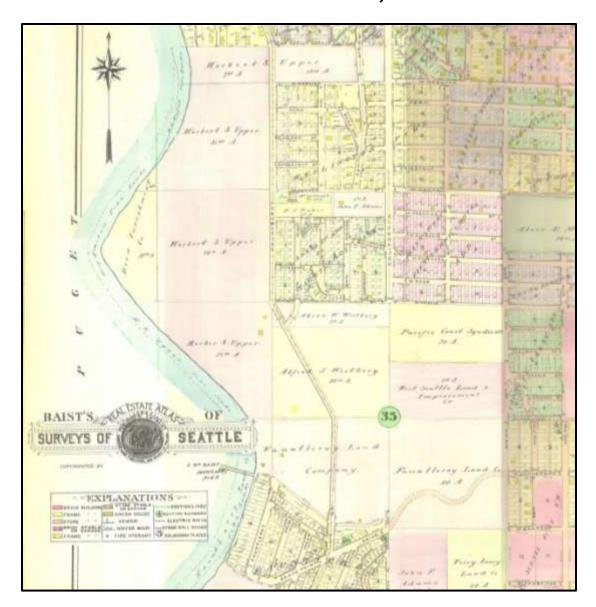
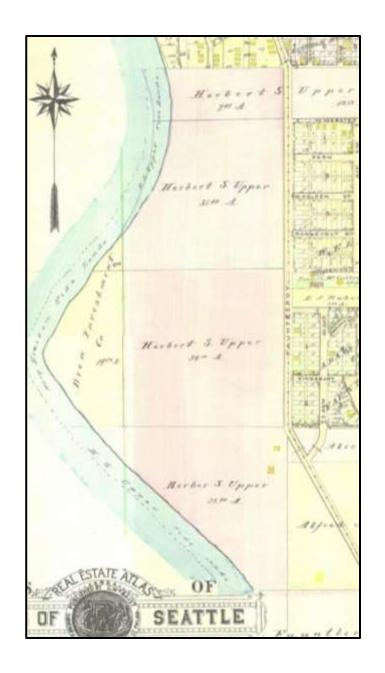


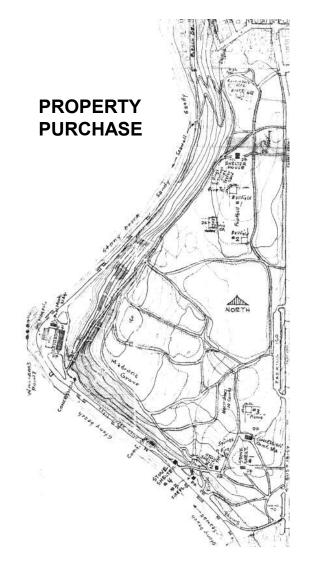
DRAWING OF FAUNTLEROY COVE, PRE-DEVELOPMENT (UNDATED)



PLAT OWNERSHIP, 1912

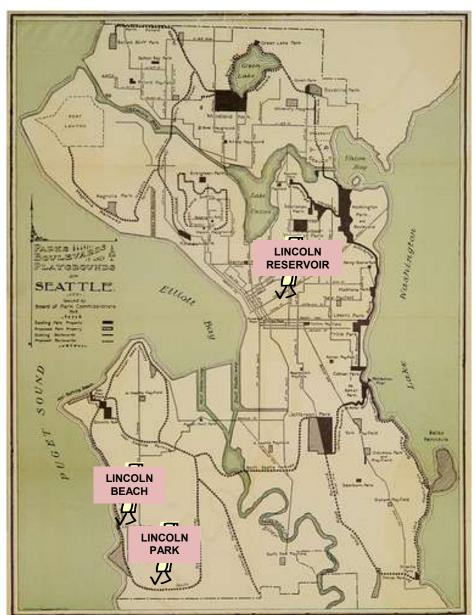


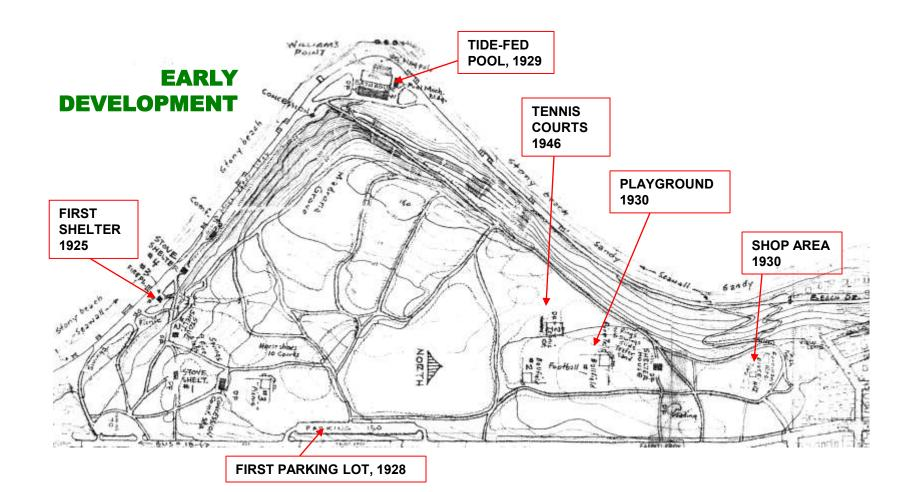




WHY 'LINCOLN'







- **•SOUTH SEAWALL**
- •STAIRWAYS
- •FIREPLACES
- •TRAILS
- **•HORSESHOE COURT**
- •CLEARING
- •PLANTING







FEATURES CAME & WENT







COLMAN POOLBUILT 1941 REFURBISHED 2012





A MAGNET FOR ACTIVITIES, THEN & NOW








SOUTH SEAWALL & PROMENADE STORM DAMAGE, 1950



WASTEWATER LINE & SEAWALL ALONG NORTH BEACH, 1958





SOUTH SEAWALL REINFORCEMENT & BEACH RENOURISHMENT 2010



PHOTOS COURTESY SEATTLE MUNICIPAL ARCHIVES, MUSEUM OF HISTORY & INDUSTRY, SEATTLE PARKS, UNIVERSITY OF WASHINGTON, WEST SEATTLE BLOG, WEST SEATTLE HERALD